

Work Session



Milwaukie City Council



COUNCIL WORK SESSION

AGENDA

City Hall Council Chambers, 10501 SE Main Street & Zoom Video Conference (www.milwaukieoregon.gov)

FEBRUARY 4, 2025

Council will hold this meeting in-person and by video conference. The public may come to City Hall, join the Zoom webinar, or watch on the <u>city's YouTube channel</u> or Comcast Cable channel 30 in city limits. For Zoom login visit https://www.milwaukieoregon.gov/citycouncil/city-council-work-session-1.

Written comments may be delivered to City Hall or emailed to ocr@milwaukieoregon.gov.

Not	e: agenda item times are estimates and are subject to change.	Page #
1.	 A. Safe Access for Everyone (SAFE) – Annual Report (4:00 p.m.) B. Street Surface Maintenance Program (SSMP) – Annual Report Staff: Jennifer Garbely, City Engineer 	1 5
2.	Council Committee Assignments – Discussion (5:00 p.m.) Staff: Joseph Briglio, Assistant City Manager	11
3.	Adjourn (5:30 p.m.)	

Executive Session. After the meeting, Council will meet in executive session pursuant to Oregon Revised Statute (ORS) 192.660 (2)(e) to conduct deliberations with persons designated by the governing body to negotiate real property transactions

Meeting Accessibility Services and Americans with Disabilities Act (ADA) Notice

The city is committed to providing equal access to public meetings. To request listening and mobility assistance services contact the Office of the City Recorder at least 48 hours before the meeting by email at <a href="https://occ.ncb/oc

Servicios de Accesibilidad para Reuniones y Aviso de la Ley de Estadounidenses con Discapacidades (ADA) La ciudad se compromete a proporcionar igualdad de acceso para reuniones públicas. Para solicitar servicios de asistencia auditiva y de movilidad, favor de comunicarse a la Oficina del Registro de la Ciudad con un mínimo de 48 horas antes de la reunión por correo electrónico a ocr@milwaukieoregon.gov o llame al 503-786-7502. Para solicitar servicios de traducción al español, envíe un correo electrónico a español@milwaukieoregon.gov al menos 48 horas antes de la reunión. El personal hará todo lo posible para responder de manera oportuna y atender las solicitudes. La mayoría de las reuniones del Consejo de la Ciudad se transmiten en vivo en el canal de YouTube de la ciudad y el Canal 30 de Comcast dentro de los límites de la ciudad.

Executive Sessions

The City Council may meet in executive session pursuant to Oregon Revised Statute (ORS) 192.660(2); all discussions are confidential; news media representatives may attend but may not disclose any information discussed. Final decisions and actions may not be taken in executive sessions.



WS 1. A. 2/4/25

Date Written: Dec. 27, 2024

OCR USE ONLY

COUNCIL STAFF REPORT

To: Mayor and City Council

Emma Sagor, City Manager

Reviewed: Joseph Briglio, Assistant City Manager

From: Jennifer Garbely, PE, City Engineer, and

Tanya Battye, Civil Engineer

Subject: Annual Report on the Safe Access for Everyone (SAFE) Program

ACTION REQUESTED

Council is asked to receive a presentation and an update on the SAFE program.

HISTORY OF PRIOR ACTIONS AND DISCUSSIONS

July 19, 2016: Council adopted Ordinance 2123 implementing the Bicycle and Pedestrian Accessibility Program (effective August 18, 2016). The Public Safety Advisory Committee (PSAC) met in August 2016 and discussed the name of the program and proposed fee to differentiate it from the existing "street charge" that supports the Street Surface Maintenance Program (SSMP). PSAC's recommendation was to name the new program and associated fee "SAFE."

January 9, 2018: city staff presented the Safe Access for Everyone (SAFE) Program resourcing proposal. Projects were grouped into three-year cycles to correspond to the bonding cycle, with a nine-year time frame to complete projects. Council confirmed that staff should proceed with the nine-year time frame and incorporate the 152 projects identified in the SAFE program into the city's Capital Improvement Plan (CIP).

March 20, 2018: Council directed staff to issue \$21,000,000 in general obligation bonds to design and construct the first phase of sidewalk projects identified in the city's SAFE program.

On February 19, 2019, November 19, 2019, June 16, 2020, May 18, 2021, May 17, 2022, staff presented the annual SAFE report to Council.

November 15, 2022: Council discussed additional bonding for the SAFE program.

June 6, 2023: Staff presented the annual SAFE report to Council.

May 7, 2024: Staff presented the annual SAFE report to Council and discussed additional bond funding.

ANALYSIS

The engineering department manages SAFE projects. SAFE projects can be designed in-house by staff, or the city can contract with a consultant to lead the design. As projects are designed (both in-house or through a consultant), engineering staff coordinates with other city departments as necessary to review design plans. A typical project can take approximately 12 to

18 months to produce a bid-ready set of design plans and the associated contract documents, and then about a year to construct.

Project selection and scheduling was driven by a need to meet SAFE priorities, address the backlog of SSMP projects, and distribute projects geographically across the city to avoid overwhelming any single area of the city with construction impacts.

SAFE Project Summary for Fiscal Year (FY) 2024

The following projects advanced in FY2024:

- Washington Street/35th Avenue under construction
- Edison Street under construction
- 27th Avenue under construction
- Harvey Street Improvements in design
- King Road Improvements in design
- Stanley Road Improvements signed IGA with the County
- Harrison Street seeking grant funding

Revenue Summary

The SAFE program resides in the city's transportation fund where revenues are collected exclusively for expenditures described in the SAFE program. Total revenues for FY2024 were \$1,700,706. To keep this report consistent with previous SAFE reports, revenues are focused on FY2024.

SAFE Program Fee: For FY2024, the SAFE program generated \$1,307,877 in fees.

Intergovernmental Grants: For FY2024, grant revenues were \$145,000

Interest and Investment Earnings Income: For FY2024, interest and investment earnings were \$247,829.

Overall Condition of the Network

Staff is working on an update to the city's 2018 adopted Americans with Disabilities Act (ADA) transition plan that will show the progress over the last 7 years. Next steps are to finalize the data, then over the next year will analyze and update the City's ADA transition plan.

Achievement of Program Goals

The SAFE program goal is to build 27.9 miles of sidewalk and 900 ADA ramps in nine years. With the approximate two-year time lag to build staff and take care of a few older projects that needed to be completed, our SAFE program will likely stretch into 11 years.

Upcoming Projects

The CIP for FY 2025-2030 has combined projects spread over upcoming fiscal years and distributed around the city. Project are listed by construction year:

FY 2025

- Ardenwald North Improvements includes Van Water Street and Roswell Street
- Bowman-Brae Park and Where Else Lane
- SAFE Spot Program
- Washington Street Area Improvements
- Waverly South/26th Avenue

Page 2 of 4 – Staff Report

FY 2026

- Harvey Street Improvements
- SAFE Spot Program
- Monroe Street Neighborhood Greenway

FY 2027

No current construction projects planned

FY 2028

- Logus Road / 40th Avenue Improvements includes Logus Road and 42nd Avenue
- International Way Improvements

FY 2029

- Ardenwald South Improvements includes 32nd Avenue and Balfour Street
- Sparrow Street Improvements

FY 2030

- North Milwaukie Downtown Improvements
- Park Street
- King Road Improvements (40th Avenue to 42nd Avenue)

BUDGET IMPACT

While the adopted CIP provides funding for projects scheduled in FY 2025 to 2026, staff will highlight upcoming challenges on specific projects and across both the SAFE and SSMP program in their presentation.

CLIMATE IMPACT

Staff maintains pavement and constructs sidewalks and bicycle facilities across the city in accordance with the goals outlined, and the funds collected, by SAFE and SSMP. The materials and equipment used in the construction of infrastructure contain embedded carbon and generate greenhouse gas emissions. To the extent possible, staff work with contractors to use more sustainable materials and methods such as warm mix asphalt and concrete with a percentage of the cement replaced by fly ash or ground slag. For streets that need to be fully rebuilt, full-depth reclamation will be used instead of complete removal and replacement. This change will save a significant amount of energy otherwise expended by trucking material to and from the construction site, with the added benefit of reducing landfill disposal and the amount of new rock required for a project. Through improved regular maintenance of city streets, the lifespan of city streets will be extended, which will reduce the need for larger and more resource intense repair projects that have greater climate impacts.

While some trees must be removed to provide the required area to construct a project, the goal is to always install more trees than are removed. When feasible, stormwater projects will now start to include the more natural, low-impact development facilities. These are smaller facilities spread throughout a project that allow better retention, cleansing, and infiltration of stormwater runoff. Where feasible on sidewalk and pathway projects, more pervious asphalt and concrete surfaces will be installed to reduce stormwater runoff. Staff are actively pursuing construction methods which bolster the health and lifespan of street trees, such as Silva cells. With CIP

projects, language in the project specifications that limit idling time of construction vehicles will be included.

EQUITY IMPACT

The SAFE program is about bringing safe access for everyone which is at the heart of bringing equity to the community. The program's goals are to remove barriers for people to walk, bike, or roll to where they need to go safely. This includes creating smooth and safe pathways for all to use, especially for populations with disabilities or who experience other mobility challenges. Therefore, the program has prioritized filling gaps in Milwaukie's network of sidewalks, curb ramps, and multi-use paths and replacing portions that don't meet ADA standards. The SAFE program efforts are the city's commitment to improving public street and sidewalk access to all and could have long-term community impacts in improving quality of life and safe access to resources. Current plans for measuring success include:

- Linear feet of sidewalks and paths added.
- Number of students attending school within a half mile of completed SAFE project.
- Number of trees preserved.
- Number of trees planted.
- Number of public engagement opportunities.

The city also collects a SAFE fee from residents as a part of the city's utility bill. Fee amounts are estimated based on the type of property and the way it is used.

WORKLOAD IMPACT

Engineering staff continues their commitment to designing, managing, and inspecting these projects, as well as seeking supplemental resources to help address current work program projects and the increasing demands on the city's street network.

COORDINATION, CONCURRENCE, OR DISSENT

Engineering staff coordinated with public works, community development, finance, and the city mangers office on these projects through our capital projects chartering process to ensure interdepartmental coordination.

STAFF RECOMMENDATION

This informational update does not contain a staff recommendation.

ALTERNATIVES

None.

ATTACHMENTS

None.

WS 1. B. 2/4/25

Date Written:

OCR USE ONLY

Jan. 11, 2025

COUNCIL STAFF REPORT

To: Mayor and City Council

Emma Sagor, City Manager

Reviewed: Joseph Briglio, Assistant City Manager

From: Jennifer Garbely, City Engineer, and

Tanya Battye, Civil Engineer

Subject: Annual Report on the Street Surface Maintenance Program (SSMP)

ACTION REQUESTED

Council is asked to receive an annual presentation and update on the SSMP.

HISTORY OF PRIOR ACTIONS AND DISCUSSIONS

January 2, 2007: The SSMP was adopted by Ordinance 1966, effective July 1, 2007. The ordinance, in concert with other related ordinances, established funding sources that included a street maintenance fee, an electric utility privilege tax, and a local gas tax. All funds were dedicated to street maintenance and rehabilitation with the goal of bringing all arterials and collectors in the city to a good or better condition within ten years.

August 6, 2013: Resolution 64-2013 authorized a contract for the 2013 SSMP Slurry Seal Project.

June 16, 2015: Resolution 65-2015 authorized a contract for the 2015 SSMP Slurry Seal Project.

March 19, 2019: Staff presented the annual SSMP report to Council.

May 21, 2019: Resolution 38-2019 authorized a contract for the 2020 SSMP Slurry Seal Project.

August 20, 2019: Resolution 54-2019 authorized a contract for the 2019 SSMP Paving Project.

September 3, 2019: Resolution 58-2019 authorized a contract for the 43rd Avenue Safe Access for Everyone (SAFE)/SSMP Improvements Project.

June 16, 2020: Staff presented the annual SSMP report to Council.

April 20, 2021: Resolution 27-2021 authorized a contract for the 2021 SSMP Slurry Seal Project.

May 18, 2021: Staff presented the annual SSMP report to Council.

September 21, 2021: Resolution 50-2021 authorized a contract for the 42nd Avenue/43rd Avenue SAFE/SSMP Improvements Project.

January 18, 2022: Resolution 8-2022 authorized a contract for the SAFE/SSMP Fiscal Year (FY) 2021 Improvements Project.

May 17, 2022: Staff presented the annual SSMP report to Council.

November 15, 2022: Council discussed additional bond funding for SSMP program.

June 6, 2023: Staff presented the annual SSMP report to Council.

August 1, 2023: Resolution 40-2023 authorized a contract for the 2023 SSMP Improvements project.

August 15, 2023: Resolution 44-2023 authorized payment for the 2023 SSMP Slurry Seal Improvement project which had been completed without a contract.

May 7, 2024: Staff presented the annual SSMP report to Council.

ANALYSIS

The engineering department manages SSMP projects. Projects can either be designed in-house by engineering staff, or the city can contract a consultant to lead the design. As projects are designed, engineering staff coordinate with other city departments to review plans and provide comments. Projects typically take around a year to 18 months to complete a bid-ready set of design plans and contract documents for each project, and then another year to two years to construct the project (depending on the amount of work).

Project selection and scheduling of SSMP projects was driven by a need to meet SAFE priorities, address the backlog of SSMP projects, and distribute projects geographically across the city to avoid overwhelming any single area of the city with construction impacts. SSMP projects also must be coordinated with other underground utility repair and replacement projects as have been identified in the city's system or master plans.

SSMP Project Summary for FY 2024 (July 01, 2023, to June 30, 2024)

Street Paving and Reconstruction: \$1,239,368 cost.

- 2024 Slurry Seal: Complete 6.0 miles (\$263,918 SSMP).
- 2024 Grind and Inlay Project: complete 2.0 miles (\$975,450.25 SSMP).

Revenue Summary

The SSMP resides in the city's transportation fund where revenues are collected specifically and exclusively for expenditures described in the SSMP program. The revenue sources for the transportation fund are described below. Total revenues for FY2024 were \$3,642,980. To keep this report consistent with previous reports, revenues are focused on FY2024 even though we are in FY2025.

Street Maintenance Fee: Revenue from the street maintenance fee for FY 2024 was \$1,077,278.

State Gas Tax: Revenue from the state gas tax for FY 2024 was \$1,804,180.

Local Gas Tax: Revenue from the two-cent per gallon local gas tax for FY 2024was \$115,970.

Electric Utility Privilege Tax: Revenue from the utility privilege tax for FY 2024 was \$400,222

Interest & Investment Income: For FY 2024, interest & investment income earned on these accounts was \$245,330.

Overall Condition of the Network

The engineering department maintains a database of street conditions for all city streets based on the Pavement Condition Index (PCI). The database is updated with our completed maintenance and rebuilding projects, and any new streets or repaired streets completed by private development. A newly paved street has a PCI of 100. Part of the decision matrix for street maintenance is based on the following generally accepted PCI values:

PCI Decision Matrix								
TIME OF IMPROVEMENT	FREEWAY	ARTERIAL	COLLECTOR	LOCAL				
Adequate	>85	>85	>80	>80				
6 to 10 years	76 to 85	76 to 85	71 to 80	66 to 80				
1 to 5 years	66 to 75	56 to 75	51 to 70	46 to 65				
NOW Rehabilitate	60 to 65	50 to 55	45 to 50	40 to 45				
NOW Reconstruct	<60	<50	<45	<40				

Achievement of Program Goals

PCI Goal: The SSMP PCI goal is to bring all arterial and collector streets to a rating of 75 or better, with adequate maintenance to sustain this level of pavement quality. The average network-wide PCI value for all streets was 56 over the past year, which is the same as the previous year.

A comprehensive evaluation of the PCI for the city's entire street network was completed by a consultant in 2019. Street condition is updated as conditions are improved, and the engineering department's goal is to bring PCI network evaluation in-house through training of existing staff. This will both save the city money in the long term and provide valuable experience for staff. An updated PCI evaluation is planned for 2025.

2023 PCI Values:

- Arterial streets: 64 (previously 67 in 2023, 68 in 2022, 69 in 2021 61 in 2020, and 63 in 2019). Arterials account for 10.1% of the street network by length and 12.0% by area.
- Collector and minor collector streets: 50 and 64, respectively (previously 53 in 2023 and 2022, 56 in 2021, 59 in 2020, and 62 in 2019). Collector and minor collector streets account for 29.5% of the city's network by length and 30.2% by area.
- Neighborhood/Local streets: 56 (previously 53 in 2023, 52 in 2022, 53 in 2021, 55 in 2020, and 57 in 2019). Local streets account for 60.4% of the city's network by length and 57.8% by area.

Average PCI values have shown a downward trend in recent years for arterial and collector streets. Improvements in neighborhood/local street average PCI is the result of the SSMP. The engineering department works each fiscal year to improve PCIs as possible through the SSMP but are limited by SSMP funding in making substantial improvements to PCIs.

Maintenance Goals: The goal is to eliminate the backlog of deferred maintenance of streets and to prevent any street from deteriorating to the point of requiring full reconstruction.

Many of the city's local streets, however, have already reached a state of deterioration that requires full reconstruction. A review of current funding plus anticipated revenue indicates a significant shortfall in meeting our goal of both maintaining arterial and collector streets and rebuilding local streets.

Stopgap Goals: The goal is to continue adequately funding the program and repair trouble spots throughout the city using street patching and pothole filling, with the expectation that these needs will diminish as the program continues. Stopgap repairs are funded through current street fund revenues.

Upcoming Projects

Below are the anticipated SSMP projects for fiscal years 2025 through 2030. The projects are listed by construction year. Active projects for the current fiscal year (FY 2025) are included in the city's Capital Improvement Plan (CIP) for FY 2028-2030.

FY 2025

- Waverly South Improvements includes Lava Drive and Waverly Court.
- Ardenwald North Improvements includes Van Water Street, Roswell Street, 28th
 Avenue, 28th Place, Sherrett Street, 30th Avenue cul-de-sac, 31st Avenue cul-de-sac.
- 26th Avenue Improvements.
- Residential Street Surface Repair (grind and inlay projects).
- Street Surface Slurry Seal.
- Washington Street Area Improvements

2026

- Harvey Street Improvements includes Harvey Street, 33rd Avenue and 36th Avenue.
- Residential Street and Surface Repair (grind and inlay projects)
- Street Surface Slurry Seal.
- King Road Improvements (43rd Avenue to Linwood Avenue)

2027

- Street Surface Slurry Seal.
- Residential Street and Surface Repair (grind and inlay projects)

2028

- Logus Road / 40th Avenue Improvements includes Logus Road, 40th Avenue, 42nd Avenue.
- International Way Improvements.
- Street Surface Slurry Seal.
- Residential Street and Surface Repair (grind and inlay projects)

2029

- Ardenwald South Improvements includes 32nd Avenue and Balfour Street.
- Sparrow Street Improvements.
- Street Surface Slurry Seal.
- Residential Street and Surface Repair (grind and inlay projects)

2030

- King Road (40th Avenue to 42nd Avenue).
- Lewelling Improvements.
- Street Surface Slurry Seal.
- Residential Street and Surface Repair (grind and inlay projects).

BUDGET IMPACT

Staff manages project scopes to proceed with the funds available but have grown increasingly concerned about the quality of paving work that can be completed with the available SSMP resources. The city hopes to use one-time resources to help fill the gaps but also wants to engage with council on a possible modification to SSMP program goals to better focus the city's efforts and priorities.

CLIMATE IMPACT

Staff maintains pavement and constructs sidewalks and bicycle facilities across the city in accordance with the goals outlined and the funds collected by SAFE and SSMP. The materials and equipment used in the construction of infrastructure contain embedded carbon and generate greenhouse gas emissions. To the extent possible, staff work with contractors to use more sustainable materials and methods such as warm mix asphalt and concrete with a percentage of the cement replaced by fly ash or ground slag. For streets that need to be fully rebuilt, full-depth reclamation will be used instead of complete removal and replacement. This change will save a significant amount of energy otherwise expended by trucking material to and from the construction site, with the added benefit of reducing landfill disposal and the amount of new rock required for a project. Through improved regular maintenance of city streets, the lifespan of city streets will be extended, which will reduce the need for larger and more resource intense repair projects that have greater climate impacts.

While some trees must be removed to provide the required area to construct a project, the goal is to always install more trees than are removed. When feasible, stormwater projects will now start to include the more natural, low-impact development facilities. These are smaller facilities spread throughout the project area that allow better retention, treatment, and infiltration of stormwater runoff. Where feasible on sidewalk and pathway projects, more pervious asphalt and concrete surfaces will be installed to reduce stormwater runoff. With CIP projects, language in the project specifications that limits idling time of construction vehicles will be included.

EQUITY IMPACT

The SSMP program provides street maintenance to roadways on a city-wide basis. The program's goals are to improve roadway conditions for all arterials, collectors, and neighborhood streets. Selection of SSMP projects is driven by combination of existing PCI indexes, geographic location, and other projects in the area. PCI indexes (or roadway condition index) are the primary factor for selecting SSMP projects. Since PCI indexes generally measure wear and tear on the roadway, they are largely independent of neighborhood demographics or other points of bias. Geographic location is also considered to ensure that SSMP projects are well distributed across all the neighborhoods within the city, and that no areas receive a disproportionate amount of SSMP funding. Engineering staff will also combine SSMP improvements with other CIP projects to reduce costs and extend the buying power of SSMP funds. The SSMP program is funded by a streets fee collected from residents as a part of the city's utility bill. Fee amounts are estimated based on the type of property and the way it is used.

WORKLOAD IMPACT

Improved street conditions will reduce maintenance demands on city staff.

COORDINATION, CONCURRENCE, OR DISSENT

Engineering staff coordinated with public works, community development, finance, and the city mangers office on these projects through our capital projects chartering process to ensure interdepartmental coordination.

STAFF RECOMMENDATION

Staff recommend continuation of the SSMP program.

ALTERNATIVES

None.

ATTACHMENTS

None.

2024 SAFE & SSMP

Program Update – Feb 4, 2025 Jennifer Garbely & Tanya Battye



SAFE PROGRAM GOAL

Accomplish the priority 1 and 2 corridor improvements within the 20-year planning horizon.

SSMP PROGRAM GOALS

Major streets at 75% or above on Pavement Condition Index

Deferred Maintenance – no concrete goal set but reconstruction of local streets should come after all preventative maintenance needs have been addressed and larger streets are brought up over 70% PCI

Prevent any street from deteriorating to the point of requiring reconstruction. Crack sealing and rehabilitation projects should be prioritized over reconstruction of already failed streets

Complete 10-year project streets

	ARTERIAL	COLLECTOR/ MINOR COLLECTOR	NEIGHBORHOOD /LOCAL
PCI	64	50	56
City Network	10%	30%	60%
Status from last year	Decreased	Decreased	Increased

SSMP Condition

Remaining SSMP Program Streets are integrated within the SAFE program bundle projects

PCI is being evaluated this spring

PCI has increased on local roads

9-year / Integrated Program Goals

27.9 miles of sidewalk

One mile of paths and trails

Four miles of bike lanes

Pave 19.5 miles of roadway

Construct or repair 899 ADA ramps

78% of the 25year SAFE program 82% implementation of the city's ADA transition plan

Complete the city's original 10year SSMP project list

9-year Project List

Completed Projects

Kronberg Park Trail

Sellwood/Madison

Ardenwald SAFE

South Downtown Improvements

McBrod Ave

Linwood Ave

Lake Road

22nd Ave

River Road

Home Ave

Wood Ave

42nd Ave

43rd Ave and Howl

Current Projects

Washington Street – June 2025

27th Ave – June 2025

Edison Street – June 2025

Ardenwald North – Oct 2025

Harvey Street – preparing to bid

King Road – preparing to bid

SAFE Spot Program – in progress

26th Ave – in design

Waverly South – in design

Stanley*

Monroe Greenway – in design

Logus Road & 40th Ave

Harrison Street – grant

Unfunded Projects

International Way

Ardenwald South

Sparrow Street

King Road (40th to 42nd)

North Milwaukie Downtown

North Milwaukie Industrial phase 1

North Milwaukie Industrial phase 2

Oatfield Road & Shell Lane

Park street & Lloyd Street

Lewelling North

Ochoco Street

Railroad Ave – applying for a grant







Ardenwald North Improvements

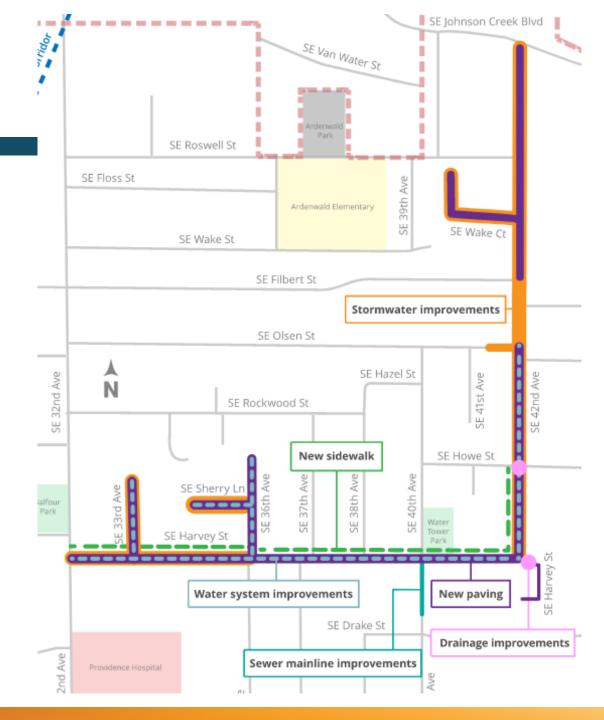
ADA Ramps – 12 Roadway – 0.91 miles Shared Road Concept

Construction starting mid-Feb 2025 to Oct 2025

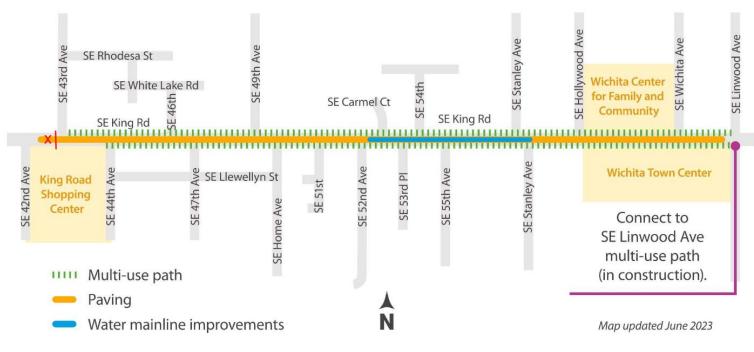


Harvey Street Improvements

- Preparing to bid the project
 - March 2025
- Cost estimate within budget



King Road Improvements



Status

- Preparing for bid
 - April 2025
- Engineer's estimate is a little high



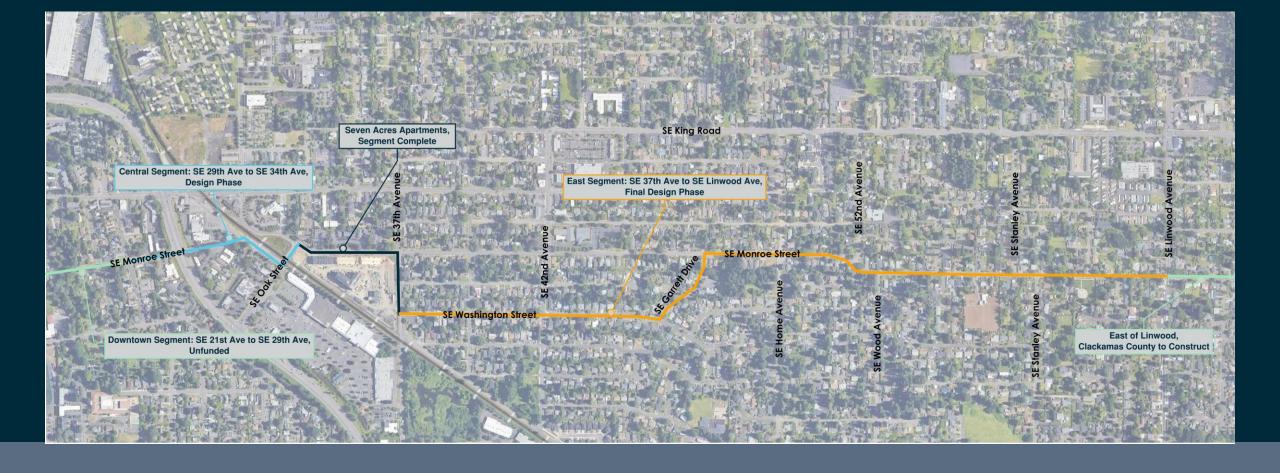




2025 SSMP Project

Currently under design for this year's slurry seal and Grind & Inlay projects

Plan to bid projects this spring



Washington-Monroe Greenway Eastern Segment – 60% design in February 2025

Central Segment – Waterline crossing 224 complete, conceptual designs for railroad crossings, RFQ for remaining design imminent

Stanley Improvements

- Funding
 - URA County \$3M
 - Safe Routes to School Grant Denied
- Project
 - Sidewalk one side from King to Johnson Creek
- Timeline
 - RFQ Mar 2025
 - design May 2025 June 2026
 - construction July 2026 Oct 2027



Plan moving forward

- Program Updates
 - TSP Update
 - Update PCI
 - ADA Transition Plan update
- Staff recommendations to move projects forwards
 - Continue to seek grant opportunities
 - Prepare design projects for construction
 - Evaluate funding resources to construction projects per budget cycle
- SAFE fee Structural adjustment



WS 2. 2/4/25

OCR USE ONLY

Jan. 22, 2025

Date Written:

COUNCIL STAFF REPORT

To: Mayor and City Council

Emma Sagor, City Manager

Reviewed: Scott Stauffer, City Recorder

From: Joseph Briglio, Assistant City Manager

Subject: 2025 Council Committee Assignments

ACTION REQUESTED

Council is asked to review the 2025 Council committee assignments matrix.

HISTORY OF PRIOR ACTIONS AND DISCUSSIONS

Every January, Council updates the matrix noting which of its members serve on various intergovernmental and regional advisory bodies.

ANALYSIS

Council last discussed committee assignments in the summer of 2024 following the May special election. The assignments are shown in the attached matrix.

Council will be reviewing the committee assignment matrix at their January 31-February 1 retreat, so the attachment included with this staff report will likely change prior to the February 4 work session. The committee assignments matrix may also be updated throughout the year as committee information changes.

ATTACHMENTS

1. 2024 Council Committee Assignments Matrix

LAST UPDATED:

29-Aug-24

	T.	0 1 1 4 4 4	2024 4	Ct. CC B	CI (ID D	M (01 11 (1 1 1 1 1 1 1 1 1 1 1 1 1 1 1	D-W
Committee	Focus	Governing Authority	2024 Appointee		Elected Rep Required	Meeting Schedule (subject to change)	Policy areas
Audit Committee	The City of Milwaukie created an Audit Committee of the	The Audit Committee is to consist of one member of the	Robert Massey	Michael Osborne	Yes	Meetings are held at least twice annually	Finance
	Milwaukie City Council to ensure that audits of the City's	City Council and one member of the City Budget					
	financial statements are completed annually in accordance	Committee each appointed by the Council for two-year					
	with Oregon state law, to share oversight responsibility of	staggered terms and two citizen members with an interest					
	the City's independent auditors with management, and to	in City government financial operations, with preference					
	assist City management in the review and selection of the	first given to a Certified Public Accountant residing					
	City's independent auditor (Res. No. 56-2012).	within City limits and second to a Certified Public					
		Accountant with City affiliation, also for a two year term.					
Boards, Committees, and	Purpose is to interview citizens who have applied to serve	Comprised of the Mayor, rotating Councilor, and Staff	Lisa Batey	Scott Stauffer	Yes	Interviews are held as needed.	Public engagement
Commissions (BCC)	on citywide Boards, Committees, and Commissions.	Liaison.					0.0.
Selection Committee							
Budget Committee	The Budget Committee is established in accordance with	The Committee includes five City Councilors plus an	Mayor and Council	Emma Sagor,	Yes	Meetings are held quarterly	Finance
	the provisions of ORS 294.336 to review the annual city	equal number of City residents who are registered voters.		Michael Osborne			
	budget document as prepared by the city budget officer	The Council appoints the citizen members for four-year					
	and to recommend an approved budget to the City Council	terms. The Budget Committee meets as directed by City					
	for adoption.	Council. Typically, the budget preparation meetings are					
		held in the early spring, with additional meetings					
		scheduled as needed and to review revenue and					
		expenditure reports					
	12 cities in Clackamas County get together for dinner and	City of Lake Oswego provides general coordination for	Mayor and Council	Emma Sagor, Scott	No	Dinners are held monthly. Typically, dinners	Intergovernmental
(CCA)	speaker events to share ideas and to network.	cities.		Stauffer		are held on the third Thursday of the month.	Affairs
Clackamas County	C-4 was founded by the County to promote a partnership	Voting membership shall consist of one elected	William Anderson	Emma Sagor	Yes	Meetings are held on the first Thursday of the	Land use and
Coordinating Committee (C-	between the County, its Cities, Special Districts, Hamlets,	representative and an elected alternate appointed by the				month starting at 6:45 p.m. in the Public	development,
4)	Villages and Community Planning Organizations (CPOs).	City Council				Services Building of Clackamas County.	Transportation,
	C-4 provides Councilors with an opportunity to network						Intergovernmental
	and work on building consensus on regional issues.						Affairs
Clackamas County	C-4 members who are within the Metro jurisdiction shall	Nominations and elections shall occur in November of	William Anderson	Emma Sagor, Joseph	Yes	Meetings are held on the third Wednesday of	Transportation, Land
Coordinating Committee (C-	be a subcommittee of C-4 named Metro subcommittee to	each even numbered year in accordance with Metro	William Anderson	Briglio	ies	the month at 7:30 in the Clackamas County's	use and development
4) – Metro Sub- Committee	discuss IPACT and MPAC issues. This subcommittee is	Charter requirements.		brigilo		Development Services Building.	use and development
4) – Metro Sub- Committee	The state of the s	Charter requirements.				Development Services building.	
	at a minimum be the body which nominates and elects cities' representatives to: JPACT, MPAC, TPAC, MTAC,						
	respectively.						
Clackamas County Fire	Purpose is to discuss collaborative opportunities, long-term	Subcommittee consists of two Fire Board members and	Adam Khosorobadi		Yes	Development Services Building 150	Public safety
District #1 District Board	facility needs, emergency preparedness, impacts of	two Council Members appointed by respective	Vacant			Beavercreek Rd.	,
Subcommittee	compression, and other challenges facing communities	jurisdiction.				Oregon City, OR 97045	
	being served.	,				, , , , , , , , , , , , , , , , , , ,	
Clackamas County Library	Purpose is to advise the Clackamas County Library Service	Committee involves 10 members that are typically	No Council Rep Needed	Brent Husher	No	Meetings are held as needed.	Libraries
District Advisory Committee	District (Board of County Commissioners) to support two	appointed by respective library board. The advisory					
	1. 12 1. 1. 12 12						
Clackamas County Childcare	county libraries and ten city libraries.	committee was created after the 2008 District creation.					
Clackanias County Ciniucate	A group convened by Clackamas County and Clackamas		Adam Khosroabadi			Meeting schedule under development.	Housing and human
•	A group convened by Clackamas County and Clackamas Education Service District on ways to provide greater		Adam Khosroabadi			Meeting schedule under development.	Housing and human services
•	A group convened by Clackamas County and Clackamas		Adam Khosroabadi			Meeting schedule under development.	
for All Task Force	A group convened by Clackamas County and Clackamas Education Service District on ways to provide greater access to affordable childcare options.	committee was created after the 2008 District creation.					services
for All Task Force Clackamas County Mayor	A group convened by Clackamas County and Clackamas Education Service District on ways to provide greater access to affordable		Adam Khosroabadi	Emma Sagor	No	Meeting schedule under development. Oregon City Library	services Intergovernmental
for All Task Force Clackamas County Mayor and Chair	A group convened by Clackamas County and Clackamas Education Service District on ways to provide greater access to affordable childcare options. Broad topics that fall outside the scope of C4.	committee was created after the 2008 District creation. Ad hoc group – no formal appointment process.	Lisa Batey	Emma Sagor		Oregon City Library	services Intergovernmental Affairs
for All Task Force Clackamas County Mayor and Chair	A group convened by Clackamas County and Clackamas Education Service District on ways to provide greater access to affordable childcare options. Broad topics that fall outside the scope of C4. Members are appointed by the Clackamas County Board of	Ad hoc group – no formal appointment process. Board is run by Clackamas County. 8 members and one		Emma Sagor	No No	Oregon City Library Meetings are the first Wednesday of each	Intergovernmental Affairs Housing and human
for All Task Force Clackamas County Mayor and Chair	A group convened by Clackamas County and Clackamas Education Service District on ways to provide greater access to affordable childcare options. Broad topics that fall outside the scope of C4. Members are appointed by the Clackamas County Board of County Commissioners. The group advocates both locally	committee was created after the 2008 District creation. Ad hoc group – no formal appointment process.	Lisa Batey	Emma Sagor		Oregon City Library Meetings are the first Wednesday of each month, 7:30	services Intergovernmental Affairs
for All Task Force Clackamas County Mayor and Chair	A group convened by Clackamas County and Clackamas Education Service District on ways to provide greater access to affordable childcare options. Broad topics that fall outside the scope of C4. Members are appointed by the Clackamas County Board of County Commissioners. The group advocates both locally and at the state level on issues related to people and	Ad hoc group – no formal appointment process. Board is run by Clackamas County. 8 members and one	Lisa Batey	Emma Sagor		Oregon City Library Meetings are the first Wednesday of each	Intergovernmental Affairs Housing and human
for All Task Force Clackamas County Mayor and Chair Community Action Board	A group convened by Clackamas County and Clackamas Education Service District on ways to provide greater access to affordable childcare options. Broad topics that fall outside the scope of C4. Members are appointed by the Clackamas County Board of County Commissioners. The group advocates both locally and at the state level on issues related to people and households with low-incomes.	Ad hoc group – no formal appointment process. Board is run by Clackamas County. 8 members and one alternate.	Lisa Batey Adam Khosroabadi	Emma Sagor	No	Oregon City Library Meetings are the first Wednesday of each month, 7:30	services Intergovernmental Affairs Housing and human services
for All Task Force Clackamas County Mayor and Chair Community Action Board Homeless Solutions	A group convened by Clackamas County and Clackamas Education Service District on ways to provide greater access to affordable childcare options. Broad topics that fall outside the scope of C4. Members are appointed by the Clackamas County Board of County Commissioners. The group advocates both locally and at the state level on issues related to people and households with low-incomes. HSCCC's purpose is to bring together citizens, agencies,	Ad hoc group – no formal appointment process. Board is run by Clackamas County. 8 members and one alternate. Steering committee made up of co-founders and	Lisa Batey Adam Khosroabadi Rebecca Stavenjord -	Emma Sagor		Oregon City Library Meetings are the first Wednesday of each month, 7:30	services Intergovernmental Affairs Housing and human services Housing and human
for All Task Force Clackamas County Mayor and Chair Community Action Board Homeless Solutions Coalition of Clackamas	A group convened by Clackamas County and Clackamas Education Service District on ways to provide greater access to affordable childcare options. Broad topics that fall outside the scope of C4. Members are appointed by the Clackamas County Board of County Commissioners. The group advocates both locally and at the state level on issues related to people and households with low-incomes. HSCCC's purpose is to bring together citizens, agencies, governments, churches, businesses, and schools in the	Ad hoc group – no formal appointment process. Board is run by Clackamas County. 8 members and one alternate. Steering committee made up of co-founders and representatives of agencies, governments, churches,	Lisa Batey Adam Khosroabadi	Emma Sagor	No	Oregon City Library Meetings are the first Wednesday of each month, 7:30	services Intergovernmental Affairs Housing and human services
for All Task Force Clackamas County Mayor and Chair Community Action Board Homeless Solutions Coalition of Clackamas	A group convened by Clackamas County and Clackamas Education Service District on ways to provide greater access to affordable childcare options. Broad topics that fall outside the scope of C4. Members are appointed by the Clackamas County Board of County Commissioners. The group advocates both locally and at the state level on issues related to people and households with low-incomes. HSCCC's purpose is to bring together citizens, agencies, governments, churches, businesses, and schools in the Oregon City region to create partnerships that reduce	Ad hoc group – no formal appointment process. Board is run by Clackamas County. 8 members and one alternate. Steering committee made up of co-founders and	Lisa Batey Adam Khosroabadi Rebecca Stavenjord - Board Member	Emma Sagor	No	Oregon City Library Meetings are the first Wednesday of each month, 7:30	services Intergovernmental Affairs Housing and human services Housing and human
for All Task Force Clackamas County Mayor and Chair Community Action Board Homeless Solutions Coalition of Clackamas	A group convened by Clackamas County and Clackamas Education Service District on ways to provide greater access to affordable childcare options. Broad topics that fall outside the scope of C4. Members are appointed by the Clackamas County Board of County Commissioners. The group advocates both locally and at the state level on issues related to people and households with low-incomes. HSCCC's purpose is to bring together citizens, agencies, governments, churches, businesses, and schools in the	Ad hoc group – no formal appointment process. Board is run by Clackamas County. 8 members and one alternate. Steering committee made up of co-founders and representatives of agencies, governments, churches,	Lisa Batey Adam Khosroabadi Rebecca Stavenjord - Board Member Adam Khosroabadi -	Emma Sagor	No	Oregon City Library Meetings are the first Wednesday of each month, 7:30	services Intergovernmental Affairs Housing and human services Housing and human
for All Task Force Clackamas County Mayor and Chair Community Action Board Homeless Solutions Coalition of Clackamas	A group convened by Clackamas County and Clackamas Education Service District on ways to provide greater access to affordable childcare options. Broad topics that fall outside the scope of C4. Members are appointed by the Clackamas County Board of County Commissioners. The group advocates both locally and at the state level on issues related to people and households with low-incomes. HSCCC's purpose is to bring together citizens, agencies, governments, churches, businesses, and schools in the Oregon City region to create partnerships that reduce	Ad hoc group – no formal appointment process. Board is run by Clackamas County. 8 members and one alternate. Steering committee made up of co-founders and representatives of agencies, governments, churches,	Lisa Batey Adam Khosroabadi Rebecca Stavenjord - Board Member Adam Khosroabadi - attends regional	Emma Sagor	No	Oregon City Library Meetings are the first Wednesday of each month, 7:30	services Intergovernmental Affairs Housing and human services Housing and human
for All Task Force Clackamas County Mayor and Chair Community Action Board Homeless Solutions Coalition of Clackamas	A group convened by Clackamas County and Clackamas Education Service District on ways to provide greater access to affordable childcare options. Broad topics that fall outside the scope of C4. Members are appointed by the Clackamas County Board of County Commissioners. The group advocates both locally and at the state level on issues related to people and households with low-incomes. HSCCC's purpose is to bring together citizens, agencies, governments, churches, businesses, and schools in the Oregon City region to create partnerships that reduce	Ad hoc group – no formal appointment process. Board is run by Clackamas County. 8 members and one alternate. Steering committee made up of co-founders and representatives of agencies, governments, churches,	Lisa Batey Adam Khosroabadi Rebecca Stavenjord - Board Member Adam Khosroabadi -	Emma Sagor	No	Oregon City Library Meetings are the first Wednesday of each month, 7:30	services Intergovernmental Affairs Housing and human services Housing and human
for All Task Force Clackamas County Mayor and Chair Community Action Board Homeless Solutions Coalition of Clackamas	A group convened by Clackamas County and Clackamas Education Service District on ways to provide greater access to affordable childcare options. Broad topics that fall outside the scope of C4. Members are appointed by the Clackamas County Board of County Commissioners. The group advocates both locally and at the state level on issues related to people and households with low-incomes. HSCCC's purpose is to bring together citizens, agencies, governments, churches, businesses, and schools in the Oregon City region to create partnerships that reduce	Ad hoc group – no formal appointment process. Board is run by Clackamas County. 8 members and one alternate. Steering committee made up of co-founders and representatives of agencies, governments, churches,	Lisa Batey Adam Khosroabadi Rebecca Stavenjord - Board Member Adam Khosroabadi - attends regional "together" groups	Emma Sagor	No	Oregon City Library Meetings are the first Wednesday of each month, 7:30	services Intergovernmental Affairs Housing and human services Housing and human
for All Task Force Clackamas County Mayor	A group convened by Clackamas County and Clackamas Education Service District on ways to provide greater access to affordable childcare options. Broad topics that fall outside the scope of C4. Members are appointed by the Clackamas County Board of County Commissioners. The group advocates both locally and at the state level on issues related to people and households with low-incomes. HSCCC's purpose is to bring together citizens, agencies, governments, churches, businesses, and schools in the Oregon City region to create partnerships that reduce	Ad hoc group – no formal appointment process. Board is run by Clackamas County. 8 members and one alternate. Steering committee made up of co-founders and representatives of agencies, governments, churches,	Lisa Batey Adam Khosroabadi Rebecca Stavenjord - Board Member Adam Khosroabadi - attends regional "together" groups Robert Massey - attends	Emma Sagor	No	Oregon City Library Meetings are the first Wednesday of each month, 7:30	services Intergovernmental Affairs Housing and human services Housing and human
for All Task Force Clackamas County Mayor and Chair Community Action Board Homeless Solutions Coalition of Clackamas	A group convened by Clackamas County and Clackamas Education Service District on ways to provide greater access to affordable childcare options. Broad topics that fall outside the scope of C4. Members are appointed by the Clackamas County Board of County Commissioners. The group advocates both locally and at the state level on issues related to people and households with low-incomes. HSCCC's purpose is to bring together citizens, agencies, governments, churches, businesses, and schools in the Oregon City region to create partnerships that reduce	Ad hoc group – no formal appointment process. Board is run by Clackamas County. 8 members and one alternate. Steering committee made up of co-founders and representatives of agencies, governments, churches,	Lisa Batey Adam Khosroabadi Rebecca Stavenjord - Board Member Adam Khosroabadi - attends regional "together" groups	Emma Sagor	No	Oregon City Library Meetings are the first Wednesday of each month, 7:30	services Intergovernmental Affairs Housing and human services Housing and human

Committee	Focus	Governing Authority	2024 Appointee	Staff Resources	Elected Rep Required	Meeting Schedule (subject to change)	Policy areas
League of Oregon Cities	Legislative Committees (any councilor can participate)	LOC Energy Policy Committee Community Development Committee	Any Councilor can participate in legislative	Emma Sagor	Yes		Intergovernmental Affairs
	()		committees				
Local Contract Review Board	Purpose is to review and adopt public contracting rules and findings as to amendments of professional services	Established via Resolution by Council.	City Council	Kelli Tucker	Yes	Meetings are held as needed.	Finance
Metro Mayor's Consortium	Advocate at Metro and State on issues that affect all metro cities.	Membership limited to 20 local mayors of the Portland Metro Region.	<u>Lisa Batey</u>	Emma Sagor	Yes	Meetings are held monthly on Wednesdays during lunchtime.	Intergovernmental Affairs
Milwaukie Redevelopment	Facilitate and support urban renewal efforts in targeted	MRC	City Council		Yes	Meet as needed during Council work, study,	Land use and
Commission	areas of the City of Milwaukie		<u>eny councir</u>		100	and regular sessions	development
Milwaukie Redevelopment Commission Community Advisory Committee	Advise MRC on investment opportunities within the tax increment financing district.	MRC	Rebecca Stavenjord		Yes	Meets as needed to develop recommendations for MRC.	Land use and development
Milwaukie Parks and Recreation Board (PARB)	Advises City Council on parks related issues.	Comprised of 8 members appointed by City Council.	Robert Massey	Peter Passarelli	Yes	Meetings are held on the 4th Wednesday of every month at 4:30 at the Ledding Library.	Parks
North Clackamas Chamber of Commerce and Public Policy Team	Purpose is to discuss policy issues in front of the Chamber for position consideration.	Representatives appointed by the Chamber Board.	Adam Khosroabadi	Vera Kolias Emma Sagor	No	Meetings are held on the first Monday of the month from 12 p.m. to 1:15 p.m. at the Chamber Offices.	Economic development
North Clackamas Parks and Recreation District Advisory Board (DAC)	Purpose is to make recommendations to the District Board of Directors on the design, planning and development of parks and the provision of recreational programs in the district.	Section E(2) of the May 1, 1990 Agreement between Clackamas County and the City provide for representation to the DAC. City Council appoints the DAC member.	<u>Lisa Batey</u>	Peter Passarelli	No	DAB meets monthly on the second Wednesday of every month from 5:00 to 7:00 PM	Natural Resources and Parks
North Clackamas Watershed Council	The North Clackamas Watershed Council's purpose is to advocate for the protection and enhancement of the watersheds' fish and wildlife habitat and improve water quality through partnership with public and private entities, habitat restoration projects, community education and outreach, and strategic planning.	The number of Council Representatives may vary between a minimum of four (4) and a maximum of thirty (30). A minimum of one position will be reserved for each of the following watersheds and sub-basin areas; Upper Kellogg, Lower Kellogg, Lower Mt Scott, Dean, Middle Mt Scott/Cedar, Phillips, Upper Mt Scott, Minthorn Spring, Boardman Creek, River Forest, and Rinearson Creek. The term of office for Council Representatives shall be three	Robert Massey	Peter Passarelli	No	Meetings are held on the third Wednesday of the month from 6:00 p.m. to 8:00 p.m. at Oak Lodge Sanitary District.	Natural Resources and Parks
Oregon Mayors Association (OMA), Portland Metro Region Team	Purpose is to create a forum for discussing a wide variety of issues, and, most importantly, a unified voice in Salem. Established in 1972, the Oregon Mayors Association is a voluntary association of persons who hold the office of mayor. OMA is recognized as an affiliate organization in cooperation with the League of Oregon Cities. Over two-thirds of Oregon mayors are active members of OMA.	The leadership of the OMA is vested in a Board of ten directors which include a President, President-elect, Secretary-Treasurer, Immediate Past President and six members at-large. The Immediate Past President and the Secretary-Treasurer serve as ex-officio-Directors. The Secretary-Treasurer position is a nonvoting position held by the Executive Director of the League of Oregon Cities Board members are elected at the annual meeting of the OMA, held at the League of Oregon Cities' Annual Conference. The OMA constitution requires that consideration be given to geographic and size diversity on	Lisa Batey.	Emma Sagor	Yes	Meetings are held as needed either by way of teleconference or at League of Oregon Cities' Meetings.	Intergovernmental Affairs
WES Advisory Committee	On Sept. 14, 2017, the Board of County Commissioners of Clackamas County (BCC) acting as the governing body of WES, created a standing advisory committee consisting of customers, stakeholders and city representatives referred to as the Water Environment Services Advisory Committee.	Clackamas County	Adam Khosroabadi	Peter Passarelli	Yes		Natural Resources and Parks, Public Utilities
Regional Water Providers Consortium	The Regional Water Providers Consortium serves as a collaborative and coordinating organization to improve the planning and management of municipal water supplies in the greater Portland, Oregon metropolitan region. Primary focus is conservation and planning interties of water systems to address emergency needs.	Formed in 1997, the Consortium serves the Multnomah, Clackamas, and Washington counties and is made up of 21 water providers and the regional government Metro. Together, these entities provide about 95 percent of the Portland metropolitan area's drinking water Members of the Consortium are cities, water districts and a people's utility district throughout the Portland, Oregon metropolitan area. The regional government Metro is also a member. Participation in the Consortium is voluntary and is funded through membership dues.	Robert Massey	Peter Passarelli	No	Meetings are held three times per year. Typically, from 6:00 p.m. to 8:30 p.m. at Metro. Usually in the Metro Chambers.	Natural Resources and Parks, Public Utilities

Page 2 of 3 **WS13**

Committee	Focus	Governing Authority	2024 Appointee	Staff Resources	Elected Rep Required	Meeting Schedule (subject to change)	Policy areas
Transportation System Plan	Community based committee that will advise on the	Committee is appointed by City Council.	William Anderson	Laura Weigel	Yes, as determined by	Approx. 12/16 meetings over 12-18 months.	Transportation
Advisory Committee	update of the TSP.				City Council	Meeting time TBD. Likely on Thursday	
						evenings from 6:00- 8:00.	

Page 3 of 3 **WS14**