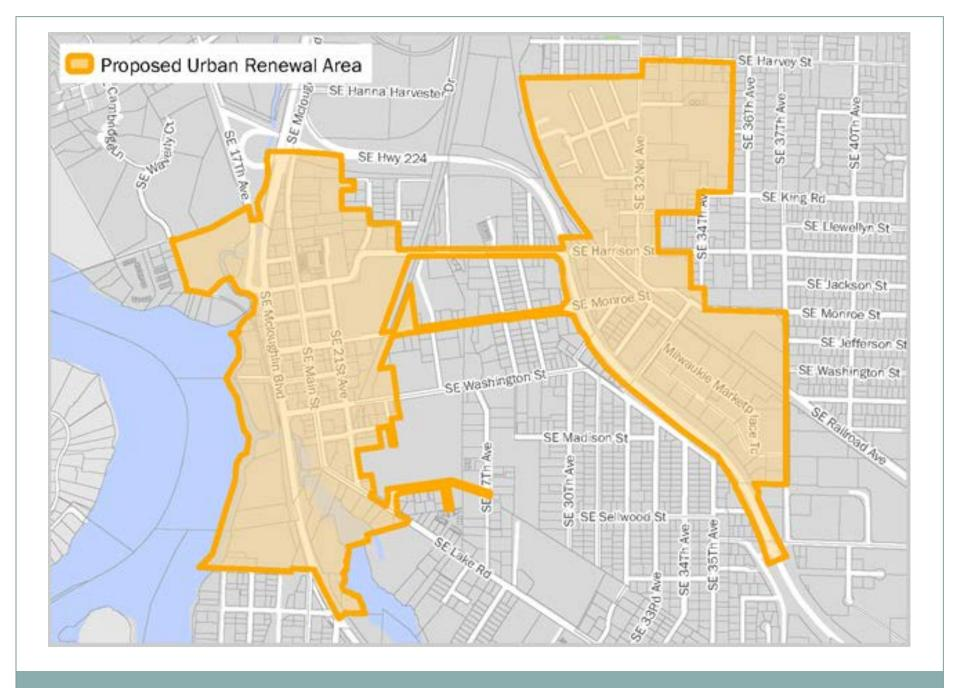
Milwaukie Urban Renewal Advisory Committee Meeting 2



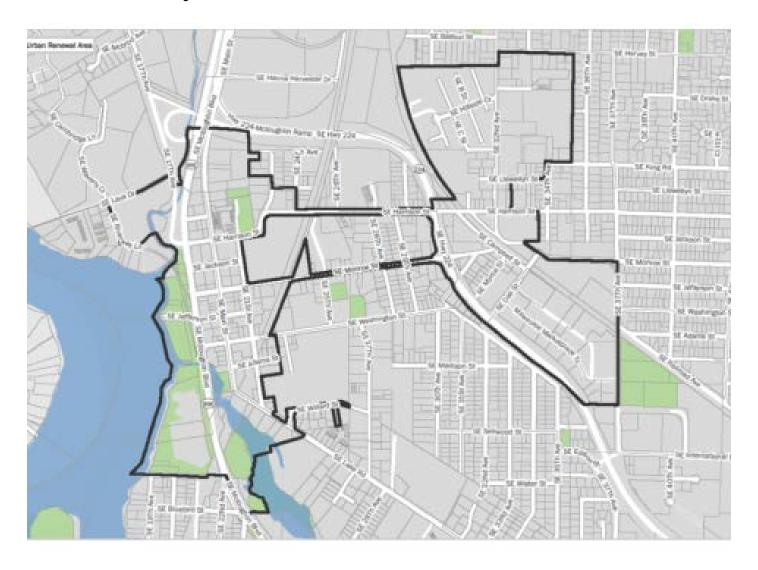


Advisory Committee Meetings

Meeting	Date	Agenda
		Urban Renewal 101/
Advisory Committee 1	17-Feb	CC direction/boundary
		Goals and Objectives
Advisory Committee 2	30-Mar	and Projects
		Finance, timing, project
Advisory Committee 3	20-Apr	prioritization
		Review draft UR Plan
Advisory Committee 4	18-May	and Report
Advisory Committee 5	31-May	if necessary



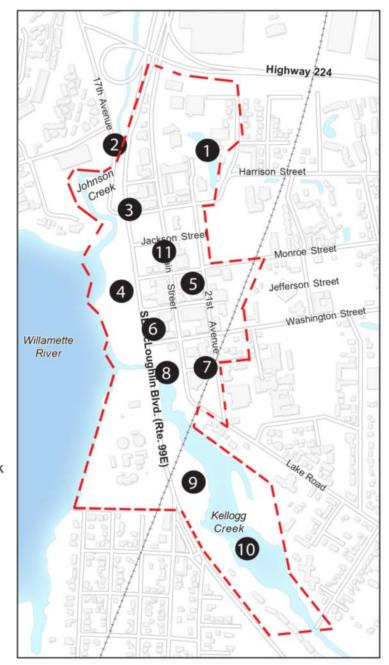
Initial Boundary

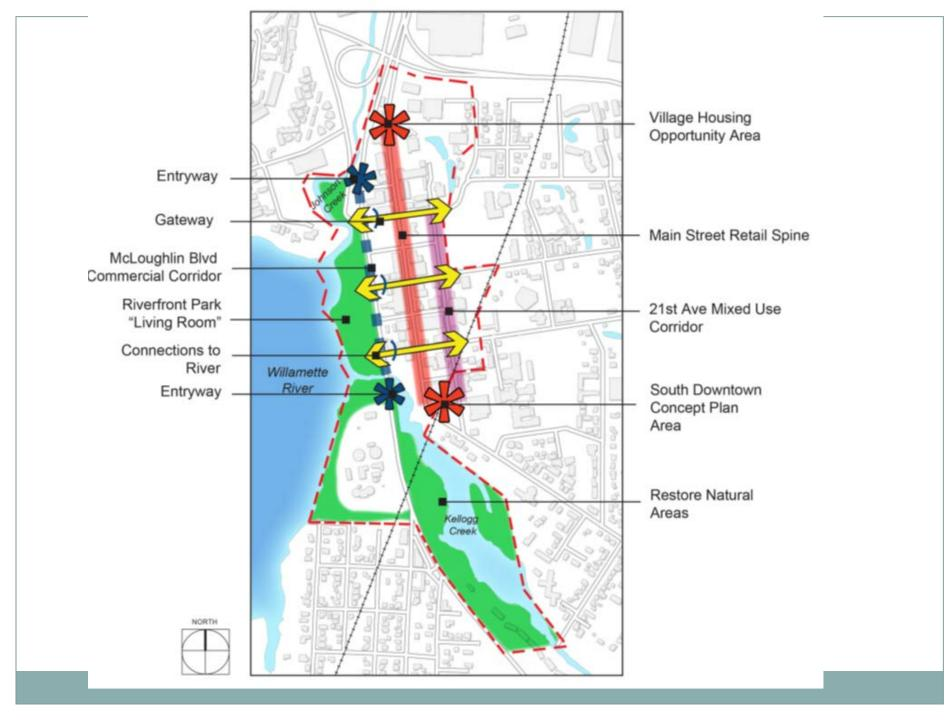


- Scott Park Improvements
- 2 17th Avenue Bicycle and Pedestrian Connection
- Gateway and Entryway Improvements
- 4 Riverfront Park Phases 3 and 4
- Streetscape Improvements (multiple locations)
- McLoughlin Blvd Improvements and McLoughlin Bridge
- South Downtown Plaza and Adams Street Connector
- 8 Dogwood Park Improvements
- 9 Kronberg Park Improvements
- Dam Removal and Restoration of Kellogg Creek
- Wayfinding Signage and Heritage Plaques (multiple locations)

NORTH







Central Milwaukie



DRAFT GOALS AND OBJECTIVES

The goals and objectives tie to the projects. They are interactive. If we add projects, we will also add goals and objectives, or if we delete projects we will check to see if goals and objectives also need to be revised.

GOALS AND OBJECTIVES

Goal 1: PUBLIC INVOLVEMENT

Goal 2: ECONOMIC DEVELOPMENT


DEVELOPMENT

Goal 3: INFRASTRUCTURE/PUBLIC

SPACES/TRANSPORTATON

Goal 4: SENSE OF PLACE

Goal 5: FISCAL STEWARDSHIP







Development/Economic Development

Development/Economic Development

Develop Public Private Partnership Tools

Façade/Storefront Improvements

Tenant Improvements

Pre-development Assistance

Small Business Development Fund

Developer Assistance

Site Planning

Astoria: Fort George Brewery and Pub





Historic building re-constructed in 1923, remodeled over 80 years later in 2006 Urban Renewal provided:

- Low interest loan for \$120,039 with an 8-year maturity date
- Storefront Improvement Grant of \$30,000

Leverage:

- SBA Loan
- State of Oregon (forgivable loan)



Central Milwaukie

Central Milwaukie transportaton

Transportation Projects in CMLUTP

Access to underdeveloped sites

Murphy Site - Extend Llewellyn St

Create conections from Meek Street to C St

Create more bike/ped connections

Oak Street, Myrtle and Penzance St and Milwaukie Marketplace

Marked ped crosswalk at west leg of intersection at Harrison and Monroe

Improve External connections to Central Milwaukie

Key Intersections for Multimodal access - Hwy 224 Oak/Harrison, Monroe and Oak

Transit Connections

Central Milwaukie Public Spaces

Create new public open space

Infrastructure: Public Spaces/Transportation

Infrastructure: Public Spaces/Transportation

Downtown Transportation

Upgrade McLoughlin north of Harrison and construct McLoughlin Bridge

Structured parking

McLoughlin Intersection Upgrades

Downtown Public Spaces


South Plaza

Riverfront Park Phases 3/4

Dogwood Park

Scott Park

Kronberg Park Ped connectons





Sense of Place

Sense of Place

Gateway/Entryway improvements along McLoughlin

Streetscape Improvements/ Public Area Requirements

Wayfinding Signage and Heritage Plaques

Parking Management (also a transportation project)

Public Private Partnerships to promote high quality design (also development)


Riverfront Park

Other park improvements




















Next Events

Advisory Committee Meeting April 20 - Financing/Timing

Community Events

Milwaukie Earth Day April 23

Farmers' Market May 22, June 26

First Friday May 6, June 3

Plus one other - either First Friday or Farmers' Market



